

Terrys Creek Waterfall

This is a small waterfall on Terrys Creek, and makes a good spot to break from the walk.

Browns Waterhole

Browns Waterhole is a wide, shallow section of the Lane Cove River, downstream of a concrete weir. There is a concrete shared cycle/footpath crossing over the top of the weir, linking Kissing Point Road, South Turramurra to Vimiera Rd, Macquarie Park. On the western side of the waterhole, there is a picnic table and small clearing with a view over this section of the river.

Conscript Pass

Conscript Pass is a small sandstone pass between the Lane Cove River and Thornleigh, on the Great North Walk. During the 1930s, some stone steps were built through a cleft in the rock as part of a public works program, in response to the depression. The pass has two main engravings. Firstly 'Conscript Pass' is followed with a downwards pointing arrow and a series of initials and numbers. On another wall (that you face when walking up) is engraved 'B Stevens' followed a surprisingly good caricature of the then Premier of NSW, Bertram Stevens. Stevens (later knighted) replaced Jack Lang in 1932 as Premier of NSW, when Lang was dismissed by the Governor (just two months Lang after opening the Sydney Harbour Bridge).

Thornleigh Oval

Thornleigh Oval is found at the intersection of Handley and Ferguson Avenues, Thornleigh. There is a large playing field, tap water, public toilets and some shelter in the awning of the club house. The oval has a car park, and a number io signs for the Great North walk and other local tracks.

Before You walk

Bushwalking is fun and a wonderful way to enjoy our natural places. Sometimes things go bad, with a bit of planning you can increase your chance of having an ejoyable and safer walk. Before setting off on your walk check

- 1) Weather Forecast (BOM Metropolitan District)
- 2) Fire Dangers (Greater Sydney Region, unknown)
- 3) Park Alerts (<u>Lane Cove National Park</u>, <u>Berowra Valley National</u> Park)
- 4) Research the walk to check your party has the skills, fitness and equipment required
- 5) Agree to stay as a group and not leave anyone to walk solo

Think before you TREK

The 'Think before you TREK' program developed by NSW Police & NPWS promotes the benefits of planning ahead for your bushwalking trip by using an easy to remember acronym:

- Take adequate supplies of food, water, navigation and first aid equipment.
- Register your planned route and tell friends and family when you expect to return.
- E Emergency beacon (PLB's) should be carried on walks with significant gaps in mobile coverage (check terrain profile).
- Keep to your planned route and follow the map and walking trails.

Topo Maps

The maps provided on wildwalks are helpful, but there are times where you may need maps covering a broader area. Maps that cover this walk include:

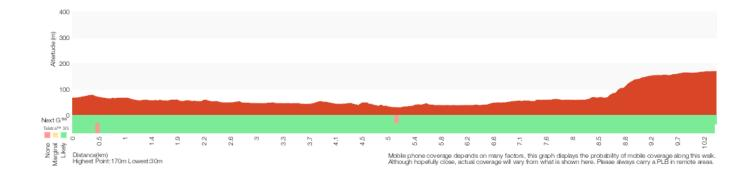
1:25 000 Map Series:91304S HORNSBY, 91303N PARRAMATTA RIVER

1:100 000 Map Series:9130 SYDNEY

Grade

This walk has been graded using the AS 2156.1-2001. The overall grade of the walk is dertermined by the highest classification along the whole track.

4	Grade 4/6 Hard track		
Length	10.3 km One way		
Time	3 hrs 45 mins		
Quality of track	Formed track, with some branches and other obstacles (3/6)		
Signs	Directional signs along the way (3/6)		
Experience Required	Some bushwalking experience recommended (3/6)		
Weather	Storms may impact on navigation and safety (3/6)		
Infrastructure	Limited facilities, not all cliffs are fenced (3/6)		



Are you ready to have fun?

Please ensure you and your group are well prepared and equipped for all possible hazards and delays. Check park closures, weather information and Fire Danger Rating before setting out. Optional side trips and alternate routes noted are not included in this walks overall grade, length or time estimate. Please allow extra time for resting and exploring areas of interest. The authors, staff and owners of wildwalks take care in preparing this information but will not accept responsibility for any inconvenience, loss or injury you may experience. Please take care, have fun - Happy Walking.

Getting there You can get to Eastwood Railway Station (gps: -33.7901, 151.0823) by car, train or bus. Car: There is free parking available.

You can get back from Thornleigh Train Station (gps: -33.7319, 151.0781) by car, train or bus. Car: There is free parking available.

Find up to date and more information inlcuding; travel directions, weather, park closures and walker feedback at http://wild.tl/ett

0 | Eastwood Railway Station

(1.3 km 23 mins) From the east side of Eastwood Railway Station, this walk heads east along Ethel Street and left into Blaxland Road. At the traffic lights at Balaclava Road, this walk turns right then immediately left Vimiera Road. As Vimiera Rd bends to the right (about 100m past Vanimo Place), this walk turns left onto a bridge, crossing Terry's Creek. This takes the walk onto a corner of Davis Avenue. The walk turns right and heads north-west along Davis Avenue, soon coming to Forrester Park.

1.28 | Forrester Park

(690 m 13 mins) Veer right: From the back of Forrester park the track follows the Terrys creek walking track sign along the bushtrack that winds through the bush and down through the valley, crossing a small bridge creek and continuing through for a while until it comes to a wooden platform where it heads down the wooden steps and along the bushtrack heading down stream along Terrys creek all the way to the top of the waterfall.

Continue straight: From the intersection the track follows the bushtrack down stream past the short rock wall and up a small rocky hill, through a few grass trees and down the other side coming to the un signposted intersection of the waterfall loop track.

1.98 | Optional sidetrip to Terrys Creek Waterfall

(30 m 1 mins) Turn right: From the intersection the track follows the bushtrack heading down towards the creek, winding around and down some rock steps to the intersection of the Terrys creek waterfall. At the end of this side trip, retrace your steps back to the main walk then Veer right.

1.98 | Terrys Creek Waterfall

This is a small waterfall on Terrys Creek, and makes a good spot to break from the walk.

1.98 | Int of Eastwood station and waterfall loop tracks

(240 m 5 mins) Veer left: From the intersection the track follows the bushtrack heading north east along the side of the valley for a short distance, turning back down towards the creek and winding through bracken ferns to the intersection of the Dense park track.

Turn left: From the intersection the track follows the bushtrack heading down stream and along side Terrys creek, winding through the bush and through a thick patch of bamboo, coming out the other side and along the creek for a short while to the intersection of the Browns Waterhole and Dence park tracks

2.21 | Int of Eastwood station and Dence park tracks

(20 m 1 mins) Turn right: From the intersection the track follows the

bushtrack heading down across the creek and up the other side to the intersection of the Browns Waterhole and Pembroke Park tracks.

2.24 | Int of Eastwood station and Pembroke park tracks

(720 m 13 mins) Turn left: From the intersection the track follows the Browns Waterhole arrow north along the bushtrack following the creek for a short while until it crosses to the other side and continues up the hill passing the number 11 signpost as it winds up and along the side of the valley for a short while, following the bushtrack as it turns back down the valley and along side the creek, passing a sewage access point and coming to a creek crossing at a thin wooden bridge. From here the track continues up the other side and along the bushtrack coming down to the intersection of the Browns Waterhole bushtrack.

Continue straight: From the intersection the track follows the bushtrack heading north along the right hand side of the creek, passing the number 12 signpost and a sewage access point as it heads through the bush to the intersection of the rest area and Terrys creek steps.

2.96 | Int of Eastwood Station and Rest area tracks

(110 m 2 mins) Turn left: From the intersection the track heads down the steps to the intersection of the Pembroke Street path at the bottom.

Veer right: From the intersection the track heads under the Epping road bridge on the right side of the creek and onto the bushtrack which winds up the gentle hill to the intersection of the Epping Road bushtrack.

3.07 | Int of Eastwood Station and Epping road track

(630 m 10 mins) Continue straight: From the intersection the track follows the Browns Waterhole arrow down the short hill passing a sewage access point and signpost 15, continuing along side the creek to the intersection of the Browns Waterhole bushtrack.

Continue straight: From the intersection the track follows the bush track north east along the bushtrack winding along the creek and down across a wooden bridge continuing up and along through the bush to the intersection of the Browns Waterhole bushtrack.

Veer right: From the intersection the track heads north down the short hill and past a sewage access point, winding along the creek to the intersection of the Browns Waterhole bushtrack.

Continue straight: From the intersection the track follows the bushtrack north passing a sewage access point and continuing through the bush as the track winds along the right hand side of the creek, passing 2 more sewage access points along the track before coming to the signposted intersection of the Browns Waterhole track.

3.7 | Signpost **16** int

(210 m 4 mins) Turn right: From the intersection the track heads east down the gentle hill and around a sewage access point, continuing up the other side for a short while to the signposted intersection of the Browns Waterhole track.

Continue straight: From the intersection the track follows the Browns Waterhole arrow through the bush, winding all the way through the bush as it winds around to a rock platform with views of the M2 motorway bridge and continues through the bush for a short while to the signposted intersection of the Browns Waterhole track.

3.91 | Signpost 18 int

(1 km 20 mins) Turn left: From the intersection the track follows the bushtrack heading down and across the creek and up the other side coming to the signposted intersection of the Crimea road and Browns Waterhole tracks Turn left: From the intersection the track follows the Browns Waterhole arrow north along the bushtrack crossing underneath the M2 moter way and continuing along, down some steps and through to the intersection of a

bushtrack winding down across the creek.

Continue straight: From the intersection the track heads north east away from the M2 overpass, following the bushtrack through the valley as it winds down some wooden steps and joins onto a metal walkway which continues through dense bushland until joining back onto a dirt track and continues all the way along to the intersection of the Browns Waterhole track.

4.93 | Int of Terry's Creek Walking Track and Brown's Wat

(40 m 1 mins) Turn left: From the intersection, this walk follows the concrete management trail down the gentle hill to the picnic tables and clearing signposted as 'Browns Waterhole'.

4.97 | Browns Waterhole

Browns Waterhole is a wide, shallow section of the Lane Cove River, downstream of a concrete weir. There is a concrete shared cycle/footpath crossing over the top of the weir, linking Kissing Point Road, South Turramurra to Vimiera Rd, Macquarie Park. On the western side of the waterhole, there is a picnic table and small clearing with a view over this section of the river.

4.97 | Browns Waterhole

(90 m 2 mins) Continue straight: From Browns Waterhole picnic area, this walk follows the management trail down to the causeway and across Browns Waterhole (caution is needed during and after rain, may become impassable). Immediately after the river, the walk comes to an intersection with the Great North Walk trail.

5.06 | Browns Waterhole int

(3.4 km 1 hr 1 mins) Veer left: From the intersection, this walk follows the 'The Great North Walk' sign along the dirt management trail, keeping the Lane Cove River to your left. After about 80m, the trail leads under some high tension power lines, where there is a mostly clear view over the river (to your left). The trail then gently leads down through the valley for about 400m to come to an intersection with Cove St trail, marked with a GNW arrow post.

Veer left: From the intersection, this walk follows the GNW arrow post downhill along the management trail for about 30m to cross a small culverted creek. The walk then follows the trail up the short hill to come to an intersection with the signposted 'STEP track' (on your right).

Continue straight: From the intersection, this walk follows the GNW arrow post and STEP Track markers along the management trail, whilst keeping the river to your left. The trail undulates through the valley (weedy in places) and tall forest for just shy of 600m, to come to a clear intersection at the bottom of a sealed management trail (on your right). This intersection is marked with another 'STEP Track' map/sign and a 'The Great North Walk' sign.

Veer left: From the intersection, the walk follows the 'The Great North Walk' sign gently downhill along the management trail, directly away from the face of the 'STEP Track' map/sign. Keeping the river to your left, the trail leads downhill for about 80m to come to a Y-intersection, where there is a 'Lane Cove Valley' map/sign and a 'Lane Cove River Park' sign pointing back along the trail.

Veer right: From the intersection, this walk follows the "Thornleigh Station' sign past the 'Lane Cove Valley' map, initially keeping the other trail and river to your left. The trail follows the valley floor, keeping the river just to your left, for a bit over 500m, to then cross the Lane Cove River at a rocky ford. This crossing may become impassable after heavy or prolonged rain. On the other side of the river, this walk continues along the trail for about 400m (with the river now close by on your right) to come to an intersection with a faint track (on your left, that leads up towards Pennant Hills Park).

Continue straight: From the intersection, the walk follows the management trail, keeping the river just to your right. After about 60m, the trail bends

right and crosses the Lane Cove River at a rocky ford, then continues along the valley floor among the fern trees (and concrete pipe access points) for about 900m to cross the Lane Cove River again at another rocky ford. (These crossings may become impassable after heavy or prolonged rain). The trail then continues along the valley floor (with the river now on your left) for just over 150m to come to an intersection at the bottom of the sealed Morona Ave trail (on your right), marked with a 'Lane Cove Valley' map/sign and a GNW arrow post.

8.41 | Int of the GNW and the Morona Ave trail

(330 m 8 mins) Veer left: From the intersection, this walk follows the GNW arrow post along the valley floor, away from the two trails, keeping the river just to your left. The track soon narrows, leading past a water depth indicator, and becomes rocky for about 150m before coming to a faint intersection, where GNW arrow post points left. Here, the walk turns left and crosses the Lane Cove River using the concrete stepping stones (this crossing may become impassable after heavy or prolonged rain) to follow the 'Thornleigh Station' sign up the timber steps for about 40m and find a GNW registration box (damaged at time of writing). The track bends sharply right and zigzags up the rocky hill for another 30m, before bending sharply left to find the 'Conscript Pass' and 'B Stevens' engravings (at the third metal hand rail).

8.74 | Conscript Pass

Conscript Pass is a small sandstone pass between the Lane Cove River and Thornleigh, on the Great North Walk. During the 1930s, some stone steps were built through a cleft in the rock as part of a public works program, in response to the depression. The pass has two main engravings. Firstly 'Conscript Pass' is followed with a downwards pointing arrow and a series of initials and numbers. On another wall (that you face when walking up) is engraved 'B Stevens' followed a surprisingly good caricature of the then Premier of NSW, Bertram Stevens. Stevens (later knighted) replaced Jack Lang in 1932 as Premier of NSW, when Lang was dismissed by the Governor (just two months Lang after opening the Sydney Harbour Bridge).

8.74 | Conscript Pass

(100 m 3 mins) Continue straight: From 'Conscript Pass', this walk heads up the stone steps through the cleft in the rock to follow the track and more stone steps uphill for about 100m, coming to a T-intersection with Lorna Pass track, marked with a GNW arrow post.

8.84 | Int of the GNW and Lorna Pass tracks

(580 m 14 mins) Veer left: From the intersection, the walk follows the 'Thornleigh' sign uphill along the rocky track, keeping the valley to your left. The track leads up a series of timber steps for about 230m, becoming steeper as they go, to come to a clear T-intersection signposted with a large 'The Great North Walk' sign, and a stone 'Lorna Pass' arrow pointing back down the track.

Veer right: From the intersection, this walk follows the GNW arrow post and 'Thornleigh Station' sign uphill along the wide rocky track. After just over 150m, the track bends left (ignoring a faint track on your right) and heads uphill for another 40m to come to the back (south-east corner) of Thornleigh Oval, marked with a 'Lane Cove National Park' signpost.

Turn right: From the intersection, this walk follows the GNW arrow post along the fence line around the oval, keeping the oval to your left. After about 100m, this walk passes in front of the clubhouse (there are toilets and a water tap on your right) to pass a 'Great North Walk' sign and come to the corner of 'Handley' and 'Ferguson' Avenues in front of the 'Thornleigh Oval' sign.

9.42 | Thornleigh Oval


Thornleigh Oval is found at the intersection of Handley and Ferguson

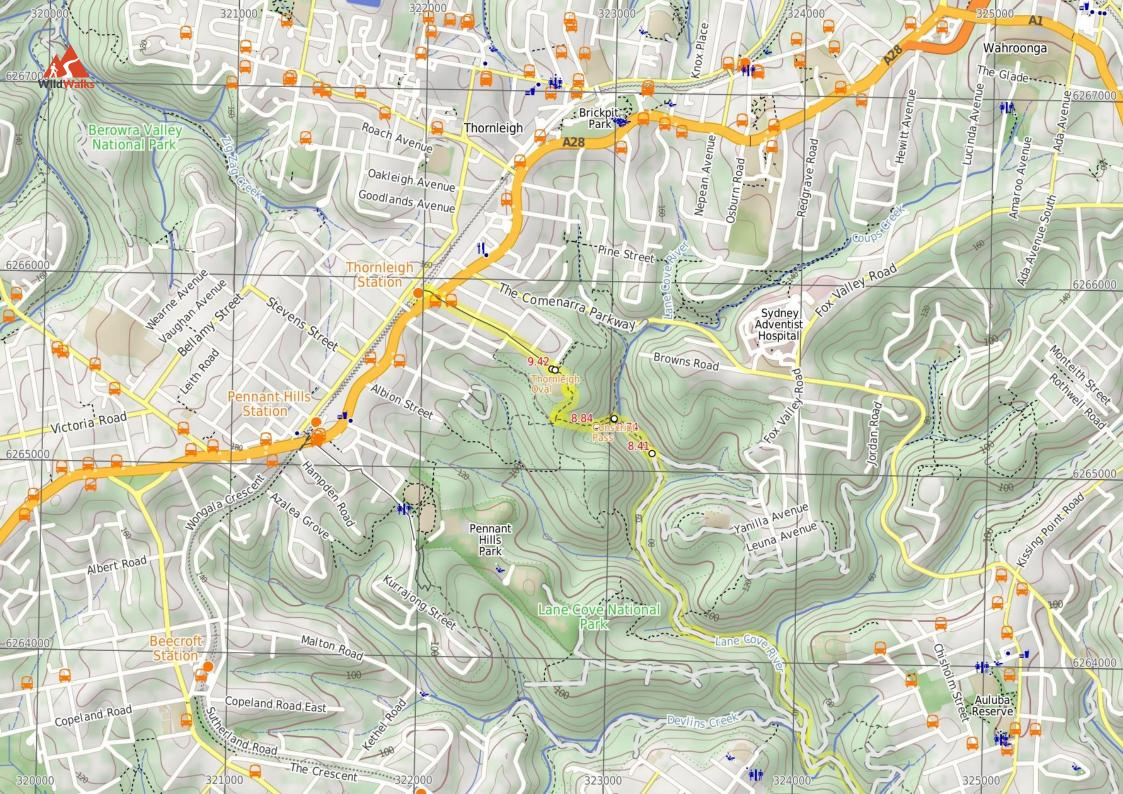
Avenues, Thornleigh. There is a large playing field, tap water, public toilets and some shelter in the awning of the club house. The oval has a car park, and a number io signs for the Great North walk and other local tracks.

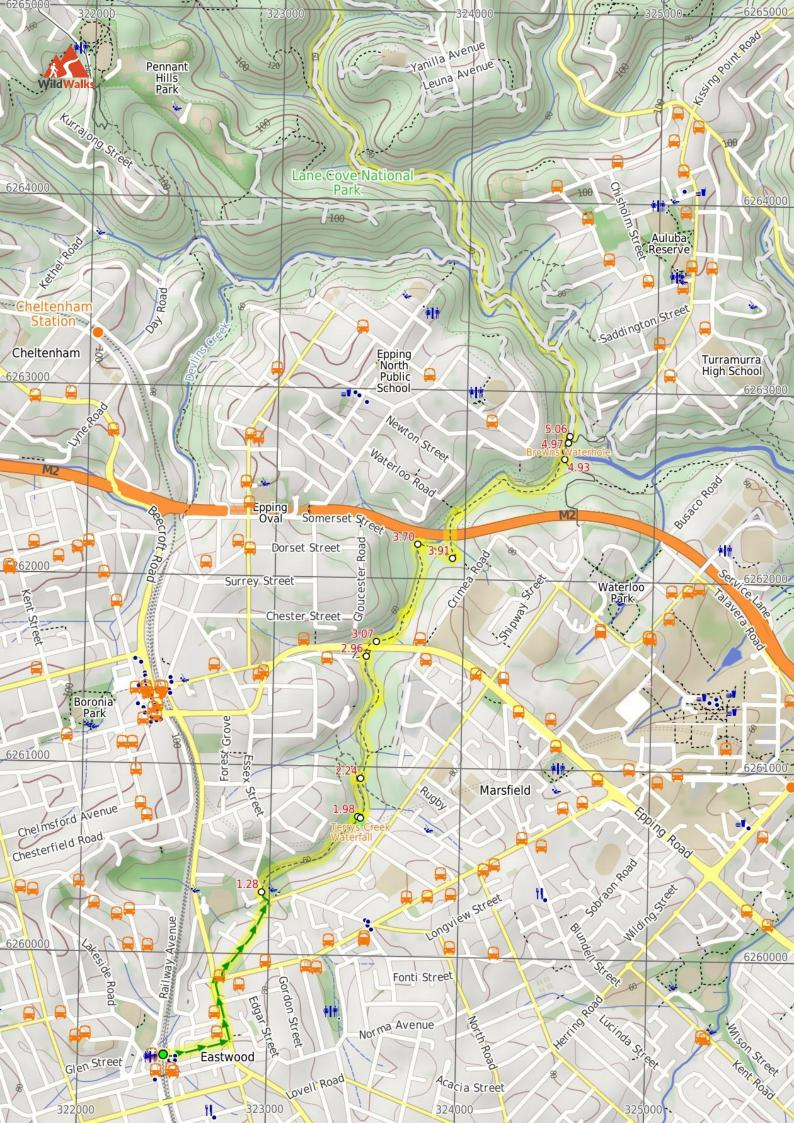
9.42 | Int of Handley and Ferguson Avenues

(920 m 16 mins) Continue straight: From the intersection, this walk follows the 'Thornleigh Station' sign across the road to follow the footpath beside 'Handley Ave'. After about 130m, the walk crosses Clifford Ave then after about 250m, crosses 'Orchard St' to follow 'Station St' almost directly ahead. About 190m along 'Station St', this walk continues straight across 'Wood St' (you can get to Parkway Plaza if you turn right here) and continues for just over 200m to find a footbridge beside Pennant Hills Rd. Here the walk heads up the ramp and crosses over the busy road then down the ramp (or steps) to find the intersection with Railway Parade.

Veer left: From the base of the steps, this walk follows the GNW arrow across 'Railway Pde', heading towards the train line. At the fence, this walk veers left and leads along the pedestrian alley for about 60m before turning right and climbing up the railway bridge steps, coming to the 'Thornleigh' Train Station.







Summary navigation sheet for the Eastwood to Thornleigh

Summary havigation sheet for the Eastwood to Thormeign					
From	Up/Dwn	Length	Initial directions (Use full tracknotes and maps for more detail) WildWalks		
Eastwood Railway Station -33.7901,151.0823 (GR Parramatta River, 225595)	20 -28	1.3 km 23 mins	From the east side of Eastwood Railway Station, this walk heads east along Ethel Street and left into Blaxland Road.		
Forrester Park -33.7824,151.0879 (GR Parramatta River, 230603)	15 -17	690 m 13 mins	Veer right: From the back of Forrester park the track follows the Terrys creek walking track sign along the bushtrack that winds through the bush and down through the valley, crossing a small bridge creek and contin		
Int of Eastwood station and waterfall loop tracks -33.7788,151.0934 (GR Parramatta River, 235607)	0 -3	30 m 1 mins	Optional sidetrip to Terrys Creek Waterfall. Turn right: From the intersection the track follows the bushtrack heading down towards the creek, winding around and down some rock steps to the intersection of the Terrys creek waterfall.		
Int of Eastwood station and waterfall loop tracks -33.7788,151.0934 (GR Parramatta River, 235607)	7 -6	240 m 5 mins	Veer left: From the intersection the track follows the bushtrack heading north east along the side of the valley for a short distance, turning back down towards the creek and winding through bracken ferns to the int		
Int of Eastwood station and Dence park tracks -33.777,151.0933 (GR Parramatta River, 235609)	0 -3	20 m 1 mins	Turn right: From the intersection the track follows the bushtrack heading down across the creek and up the other side to the intersection of the Browns Waterhole and Pembroke Park tracks.		
Int of Eastwood station and Pembroke park tracks -33.777,151.0935 (GR Parramatta River, 235609)	7 -15	720 m 13 mins	Turn left: From the intersection the track follows the Browns Waterhole arrow north along the bushtrack following the creek for a short while until it crosses to the other side and continues up the hill passing the		
Int of Eastwood Station and Rest area tracks -33.7712,151.0939 (GR Parramatta River, 235616)	0 -1	110 m 2 mins	Turn left: From the intersection the track heads down the steps to the intersection of the Pembroke Street path at the bottom.		
Int of Eastwood Station and Epping road track -33.7705,151.0944 (GR Parramatta River, 235617)	7 -8	630 m 10 mins	Continue straight: From the intersection the track follows the Browns Waterhole arrow down the short hill passing a sewage access point and signpost 15, continuing along side the creek to the intersection of the Bro		
Signpost 16 int -33.7658,151.0968 (GR Parramatta River, 238622)	10 0	210 m 4 mins	Turn right: From the intersection the track heads east down the gentle hill and around a sewage access point, continuing up the other side for a short while to the signposted intersection of the Browns Waterhole track.		
Signpost 18 int -33.7665,151.0988 (GR Parramatta River, 239621)	20 -37	1 km 20 mins	Turn left: From the intersection the track follows the bushtrack heading down and across the creek and up the other side coming to the signposted intersection of the Crimea road and Browns Waterhole tracks Turn left		
Int of Terry's Creek Walking Track and Brown's Waterhole Servicetrail -33.7618,151.1052 (GR Parramatta River, 245626)	0 -3	40 m 1 mins	Turn left: From the intersection, this walk follows the concrete management trail down the gentle hill to the picnic tables and clearing signposted as 'Browns Waterhole'.		
Browns Waterhole -33.7614,151.1053 (GR Parramatta River, 245627)	1 -5	90 m 2 mins	Continue straight: From Browns Waterhole picnic area, this walk follows the management trail down to the causeway and across Browns Waterhole (caution is needed during and after rain, may become impassable).		
Browns Waterhole int -33.7607,151.1055 (GR Parramatta River, 245628)	86 -46	3.4 km 1 hr 1 mins	Veer left: From the intersection, this walk follows the 'The Great North Walk' sign along the dirt management trail, keeping the Lane Cove River to your left.		
Int of the GNW and the Morona Ave trail -33.7395,151.0917 (GR Hornsby, 232651)	24 -8	330 m 8 mins	Veer left: From the intersection, this walk follows the GNW arrow post along the valley floor, away from the two trails, keeping the river just to your left.		
Conscript Pass -33.7378,151.0896 (GR Hornsby, 230653)	19 0	100 m 3 mins	Continue straight: From 'Conscript Pass', this walk heads up the stone steps through the cleft in the rock to follow the track and more stone steps uphill for about 100m, coming to a T-intersection with Lorna Pass t		
Int of the GNW and Lorna Pass tracks -33.7382,151.0885 (GR Hornsby, 229652)	50 0	580 m 14 mins	Veer left: From the intersection, the walk follows the 'Thornleigh' sign uphill along the rocky track, keeping the valley to your left.		
Int of Handley and Ferguson Avenues -33.7354,151.086 (GR Hornsby, 227655)	19 -5	920 m 16 mins	Continue straight: From the intersection, this walk follows the 'Thornleigh Station' sign across the road to follow the footpath beside 'Handley Ave'.		
	Eastwood Railway Station -33.7901,151.0823 (GR Parramatta River, 225595) Forrester Park -33.7824,151.0879 (GR Parramatta River, 230603) Int of Eastwood station and waterfall loop tracks -33.7788,151.0934 (GR Parramatta River, 235607) Int of Eastwood station and waterfall loop tracks -33.7788,151.0934 (GR Parramatta River, 235607) Int of Eastwood station and Dence park tracks -33.777,151.0933 (GR Parramatta River, 235609) Int of Eastwood station and Pembroke park tracks -33.777,151.0935 (GR Parramatta River, 235609) Int of Eastwood Station and Rest area tracks -33.7712,151.0939 (GR Parramatta River, 235616) Int of Eastwood Station and Epping road track -33.7705,151.0939 (GR Parramatta River, 235617) Signpost 16 int -33.7658,151.0968 (GR Parramatta River, 238622) Signpost 18 int -33.7665,151.0988 (GR Parramatta River, 239621) Int of Terry's Creek Walking Track and Brown's Waterhole Servicetrail -33.7618,151.1052 (GR Parramatta River, 245626) Browns Waterhole -33.7607,151.1053 (GR Parramatta River, 245627) Browns Waterhole int -33.7607,151.1055 (GR Parramatta River, 245628) Int of the GNW and the Morona Ave trail -33.7395,151.0917 (GR Hornsby, 230653) Int of the GNW and Lorna Pass tracks -33.7378,151.0886 (GR Hornsby, 229652) Int of Handley and Ferguson Avenues	Eastwood Railway Station -33.7901,151.0823 (GR Parramatta River, 225595) -28 Forrester Park -33.7824,151.0879 (GR Parramatta River, 230603) -17 Int of Eastwood station and waterfall loop tracks -33.7788,151.0934 (GR Parramatta River, 235607) -3 Int of Eastwood station and waterfall loop tracks -33.7788,151.0934 (GR Parramatta River, 235607) -6 Int of Eastwood station and Dence park tracks -33.777,151.0934 (GR Parramatta River, 235609) -3 Int of Eastwood station and Pembroke park tracks -33.777,151.0933 (GR Parramatta River, 235609) -15 Int of Eastwood Station and Rest area tracks -33.777,151.0935 (GR Parramatta River, 235616) -1 Int of Eastwood Station and Epping road track -33.7705,151.0939 (GR Parramatta River, 235617) -8 Signpost 16 int -33.7658,151.0968 (GR Parramatta River, 238622) 0 Signpost 18 int -33.7665,151.0988 (GR Parramatta River, 239621) -37 Int of Terry's Creek Walking Track and Brown's Waterhole Servicetrail -33.7618,151.1052 (GR Parramatta River, 245626) Browns Waterhole -33.7614,151.1053 (GR Parramatta River, 245627) -5 Browns Waterhole int -33.7607,151.1055 (GR Parramatta River, 245628) -46 Int of the GNW and the Morona Ave trail -33.7395,151.0917 (GR Hornsby, 232651) -8 Conscript Pass -33.7378,151.0896 (GR Hornsby, 230653) Int of the GNW and Lorna Pass tracks -33.7382,151.0885 (GR Hornsby, 229652) Int of Handley and Ferguson Avenues	Eastwood Railway Station -33.7901,151.0823 (GR Parramatta River, 225595) -28 23 mins Forrester Park -33.7824,151.0879 (GR Parramatta River, 230603) -17 13 mins Int of Eastwood station and waterfall loop tracks -33.7788,151.0934 (GR Parramatta River, 235607) -3 1 mins Int of Eastwood station and waterfall loop tracks -33.7788,151.0934 (GR Parramatta River, 235607) -6 5 mins Int of Eastwood station and Dence park tracks -33.777,151.0933 (GR Parramatta River, 235607) -6 5 mins Int of Eastwood station and Dence park tracks -33.777,151.0933 (GR Parramatta River, 235609) -15 13 mins Int of Eastwood Station and Pembroke park tracks -33.777,151.0935 (GR Parramatta River, 235609) -15 13 mins Int of Eastwood Station and Rest area tracks 0 110 m -33.7712,151.0939 (GR Parramatta River, 235616) -1 2 mins Int of Eastwood Station and Epping road track -33.7705,151.0944 (GR Parramatta River, 235617) -8 10 mins Signpost 16 int -33.7658,151.0968 (GR Parramatta River, 238622) 0 4 mins Signpost 18 int -33.7665,151.0988 (GR Parramatta River, 239621) 1nt of Terry's Creek Walking Track and Brown's Waterhole Servicetrail -33.7618,151.1052 (GR Parramatta River, 245626) Browns Waterhole Browns Waterhole -33.7614,151.1053 (GR Parramatta River, 245626) Browns Waterhole int -33.7607,151.1055 (GR Parramatta River, 245628) Browns Waterhole int -33.7395,151.0917 (GR Hornsby, 232651) -8 8 mins Conscript Pass -33.738,151.0896 (GR Hornsby, 230653) 1nt of the GNW and the Morona Ave trail -33.738,151.0896 (GR Hornsby, 230653) 1nt of Handley and Ferguson Avenues		